# The Evolution of Stormwater Management in Northeast Illinois

or "How to Avoid Surface Water Disaster"



**Kurt Woolford, P.E., CFM, LEED AP Chief Engineer** 



#### **AGENDA**

- Chicago's Early Days
- 1960's Flood Hazard Maps
- 1970's Detention Basins
- 1980's Ditka Flood Era
- 1990's County Stormwater Ordinances
- Current: Green Infrastructure
- Future: Urban Flooding

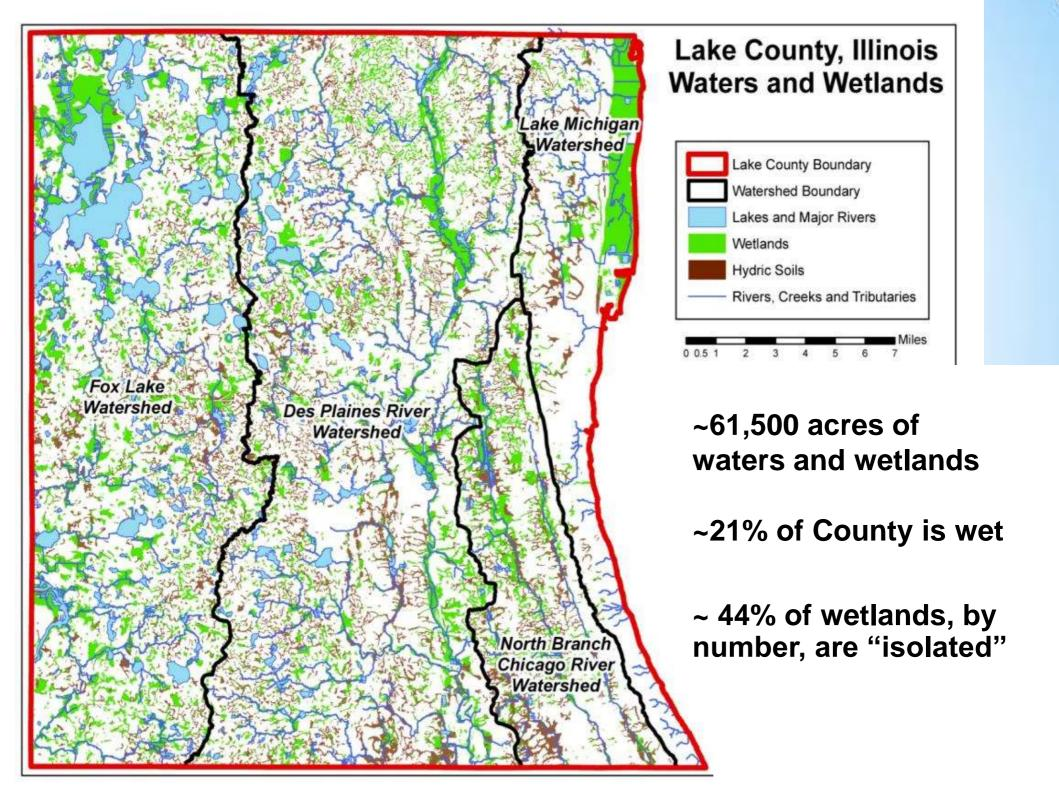


#### 170 Lakes and 400 Miles of Streams and Rivers

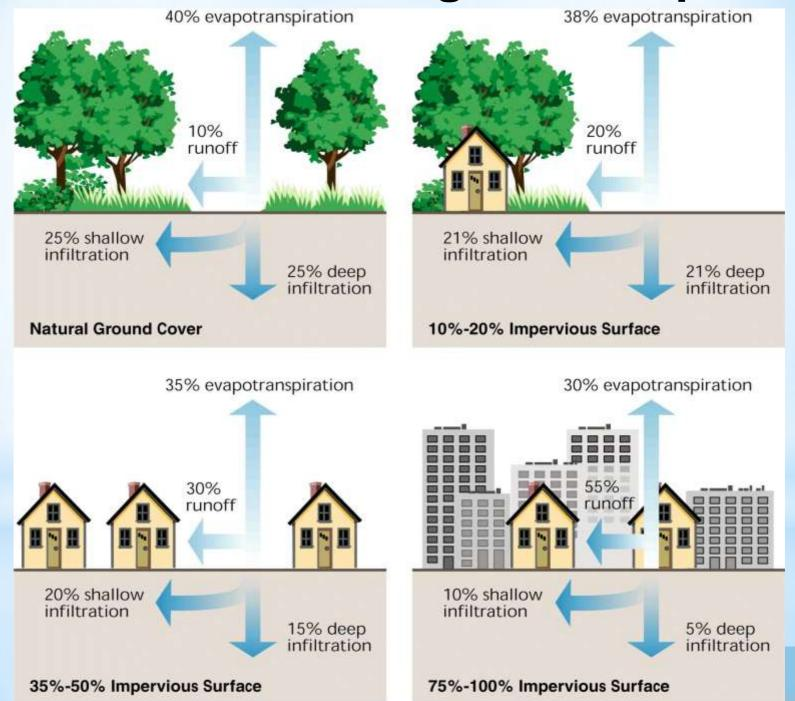








#### Why is Stormwater Management Important?



## Earliest Recorded Flood in Chicago

into the Mississippi. The bark, having entered this river, could easily sail to the Gulf of Mexico."

Marquette returned to Chicago late in 1674, and wintered "two leagues" from the lake, adjacent to the west fork of the south branch of the Chicago river, near Robey street. On March 29, 1675, he was driven from his cabin by flood waters, due to the spring breakup of the Desplaines river and ice gorges. He secured his effects in trees

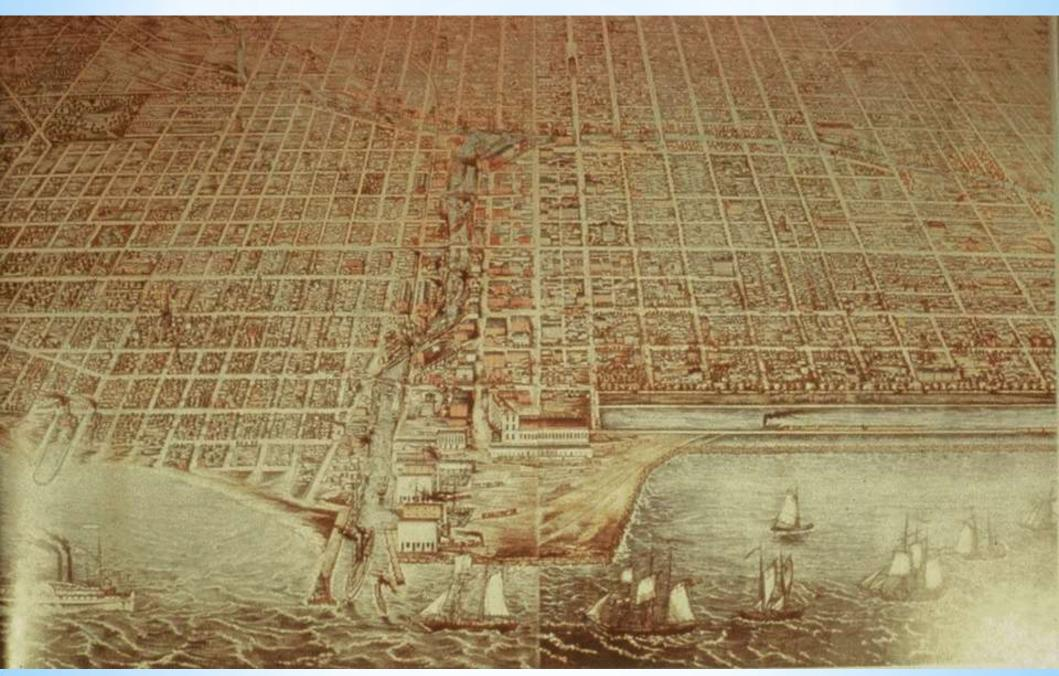




## Chicago River Landscape



## **Rapidly Growing City**

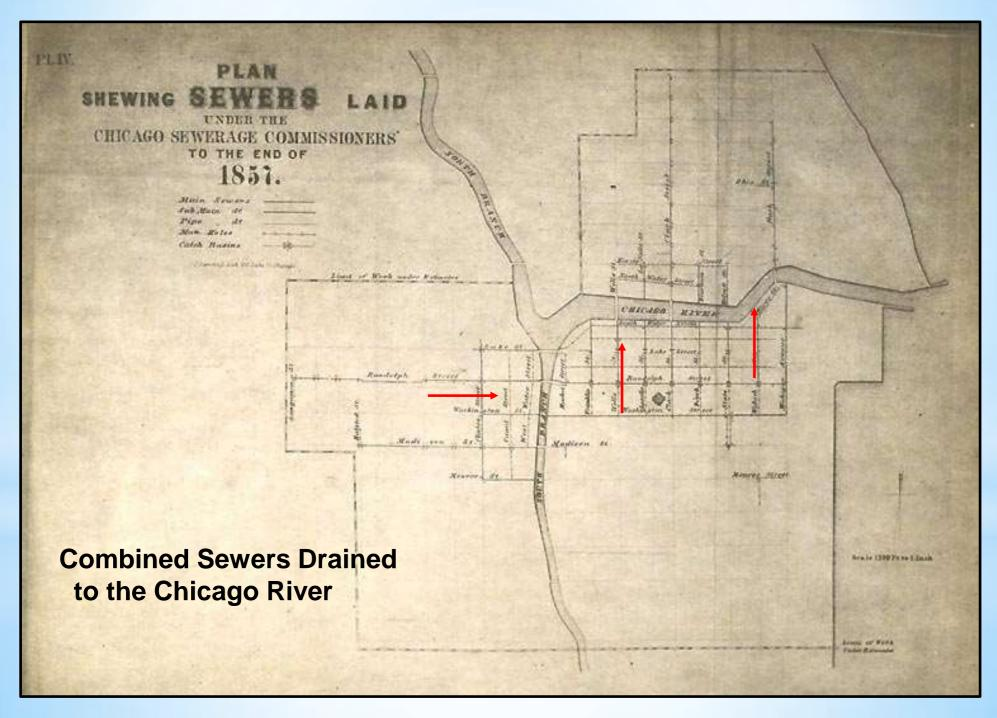


**Courtesy of Chicago Historical Society** 


## First Municipal Water Supply System 1853




#### **Combined Sewers 1857**




#### Raising Street to Build Combined Sewers



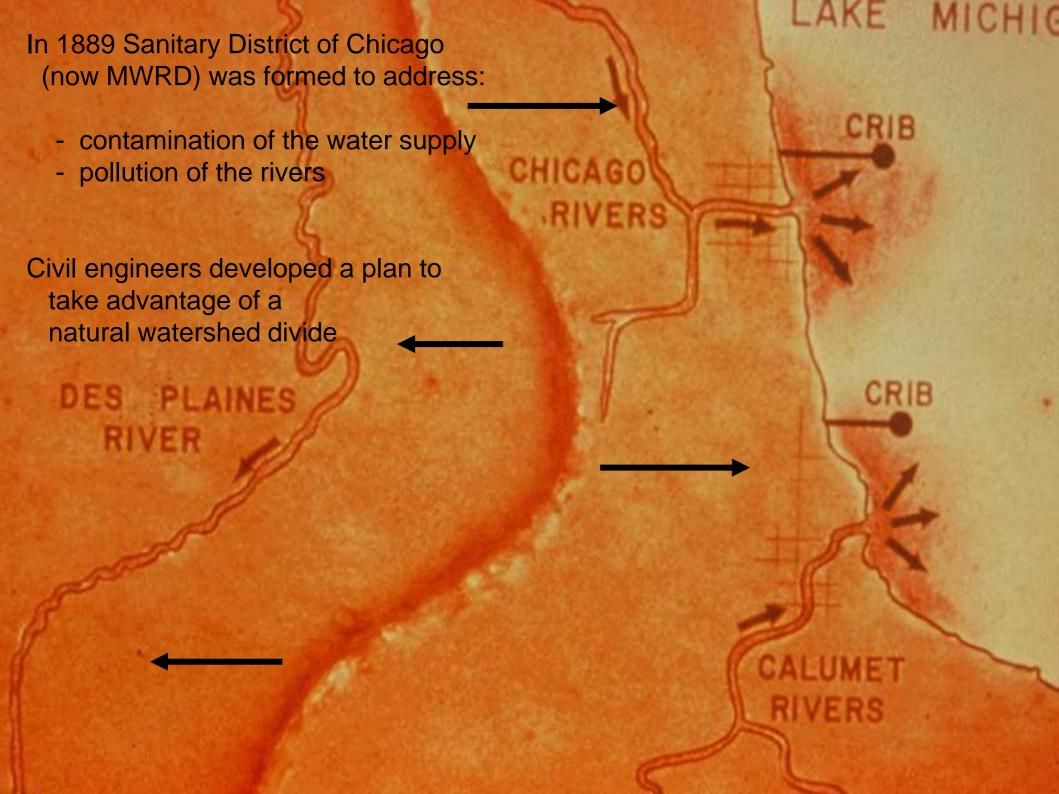
#### **Improving Sewer Infrastructure Performance**



#### Inherent Conflict...



... Need a Solution!

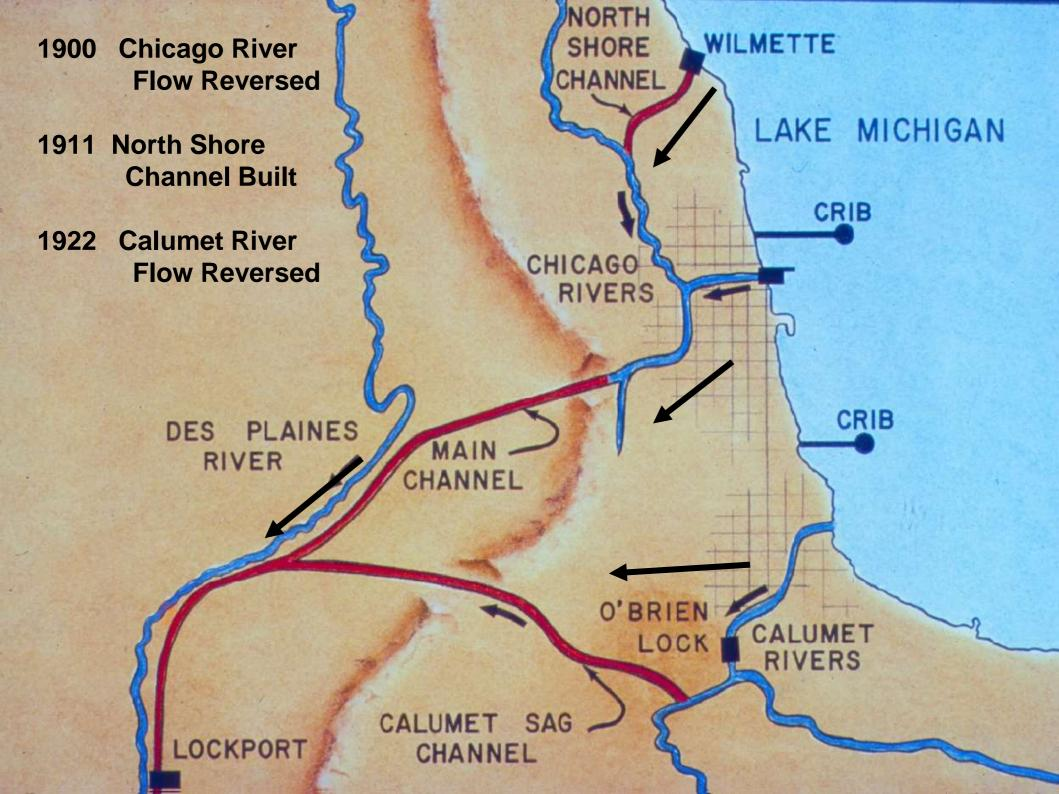


## Chicago School of Earth Moving 1892-1900





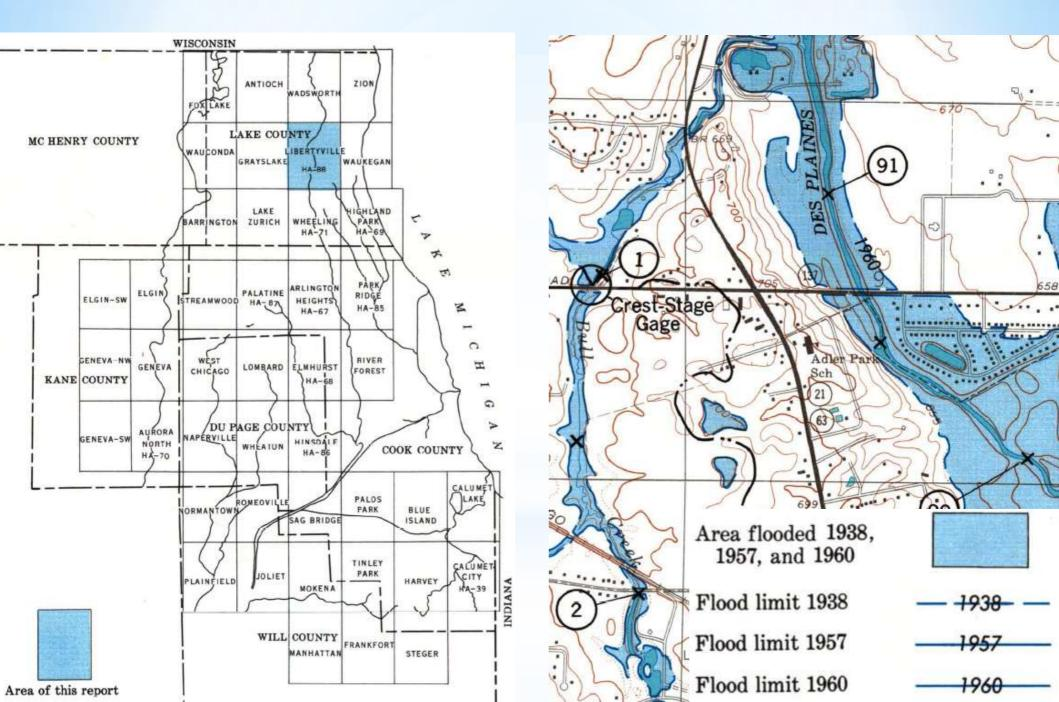
**Courtesy of Metropolitan Water Reclamation District** 



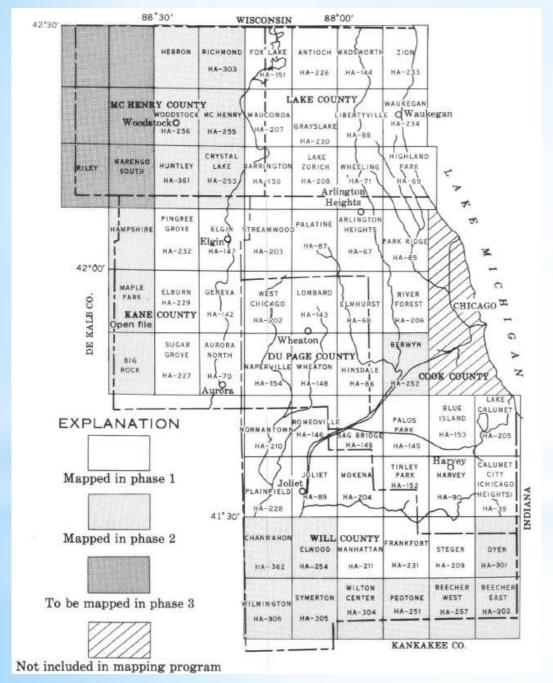


CHICAGO RIVER CONTROLLING WORKS

### Hydrologic Atlases (HA Maps) Phase 1



#### **Urban Development Advised to Avoid Floodplains**



1964 NIPC Model Floodplain Zoning Ordinance

1967 MWRD (then known as MSD) Policy for Permit Issuance

1969 HA-MAP Coverage

#### Rise of the Detention Basins

- Richard Nixon was President.
- Engineering calculations were performed with a slide rule and charts.
- Suburban Cook County was undergoing rapid development as cornfields became subdivisions and shopping malls.
- MSD Blue Ribbon Committee formed in 1969. Developed Stormwater
  Regulations as a Companion Ordinance for MWRD Sewer Permit Ordinance.
- Companion Ordinance adopted in 1970
- Effective date: January 1, 1972. First agency in the nation to require site detention. I-294 demarcation.

#### 1980's Ditka Flood Era

- Chicago Bears win Super Bowl XX. Life is good...
- 8 months later extreme floods hit the region
- Less than a year later catastrophic floods hit the region again
- State legislation is enacted to allow Northeast Illinois Counties to development Comprehensive Stormwater Plans and Ordinances
- Bears don't go back to the Super Bowl for 20 years

#### Lake County SMC's Regulatory Program


WDO first adopted October 18, 1992

Establish consistent, uniform, minimum county-wide requirements for new development.

#### Seek balanced input from:

- Governmental agencies
- Municipalities
- Environmental
- Property owners and developers

Done in a public forum.





**Wet Detention Basins** 


**Dry Detention Basins** 





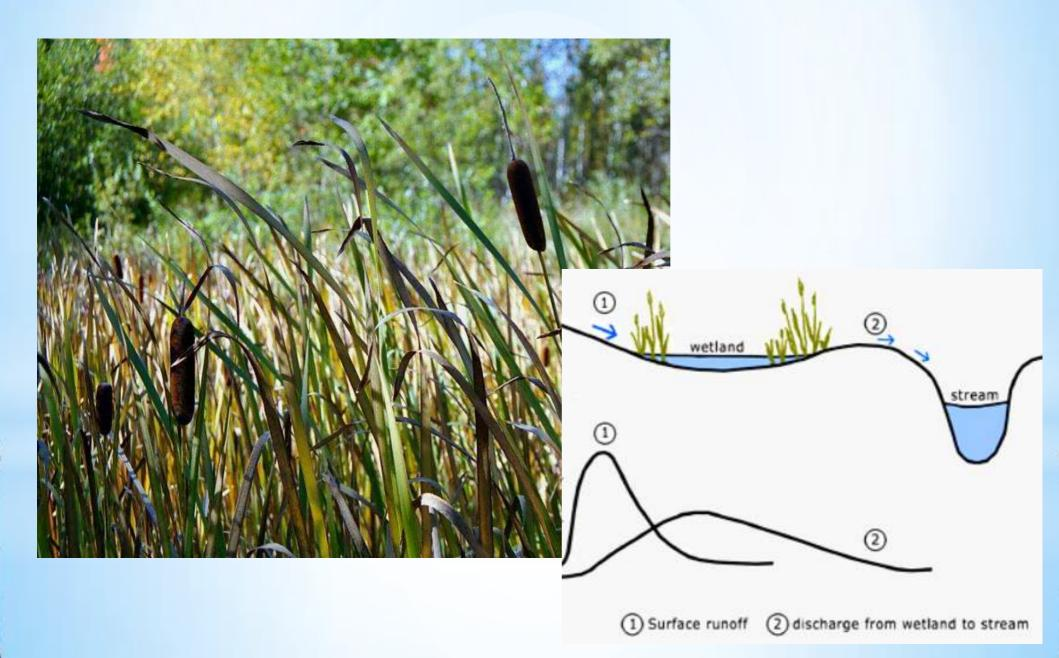
Native Plant Buffers

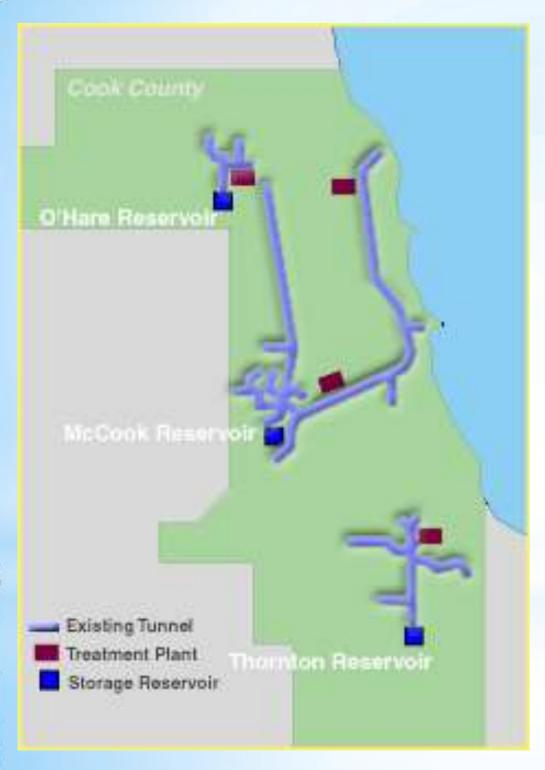




Vegetated Swales a.k.a 'Ditches'



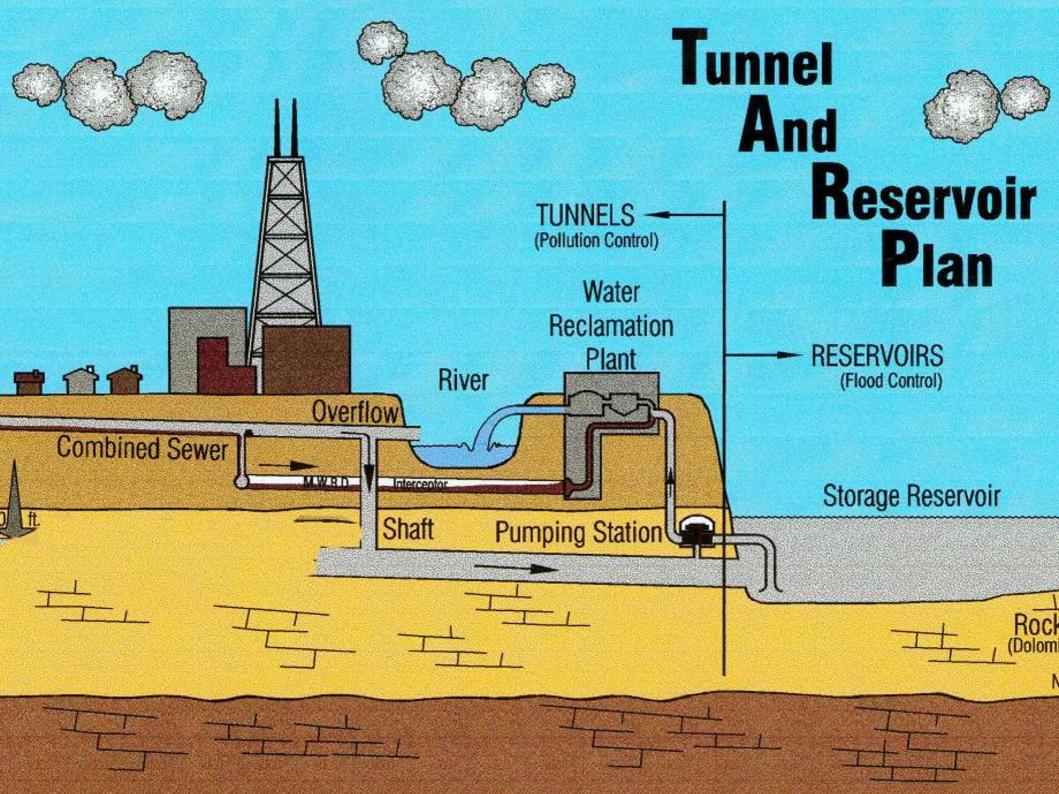




## **TARP**

## Tunnel and Reservoir Plan aka "Deep Tunnel"

- \*Phase I Tunnel
  - \* 109.4 miles, 30'd, ~210 ft deep
  - \*Completed 2006
- \*Phase II Reservoirs
  - \*O'Hare 1996, 350MG
  - \*McCook 2014, 2024 10BG
  - \* Thornton 2003, 3.1BG, 2014, 7.9BG



#### 17' Branch Tunnel Meets 32' Main Tunnel



#### **Thornton Reservoir 2004**





#### **Green Infrastructure**

Designers are given a wide degree of flexibility in meeting the requirements







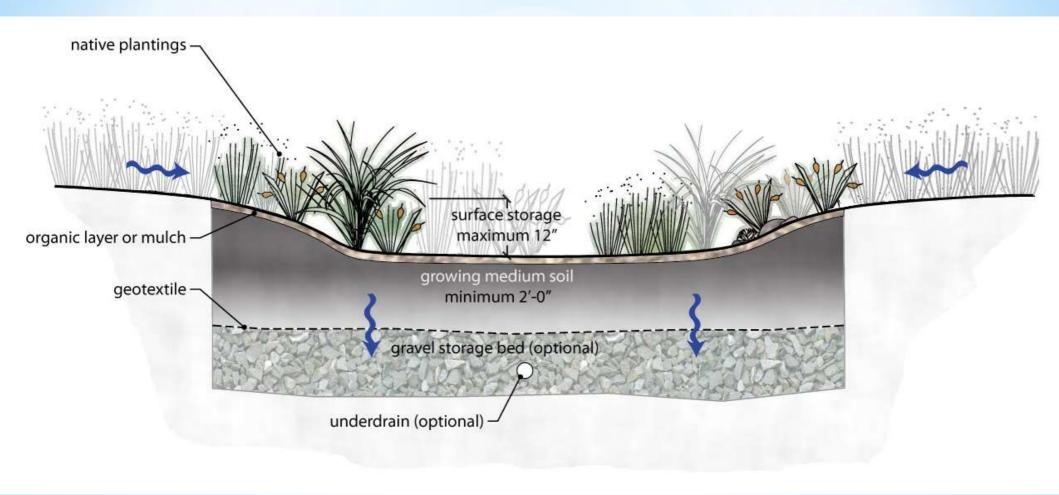
Permeable pavement



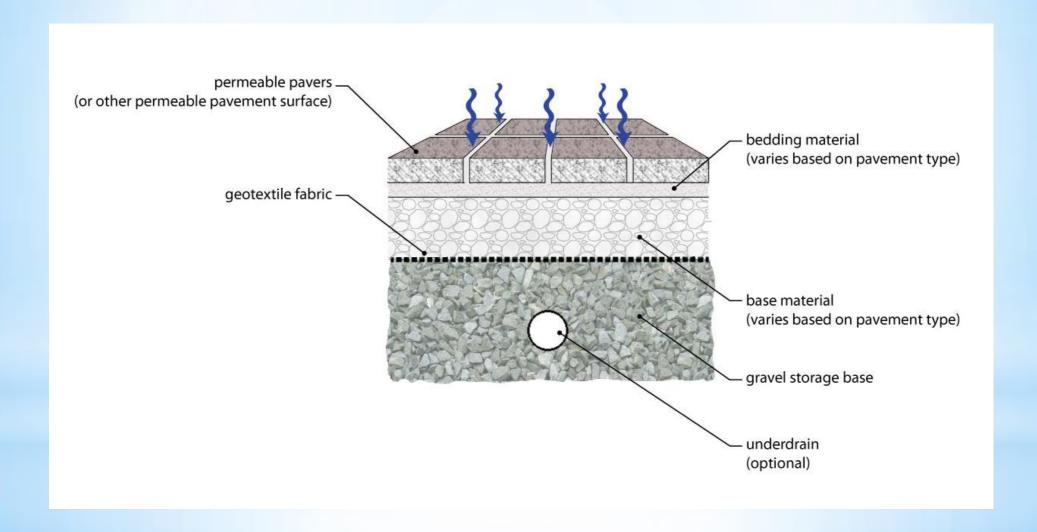
**Bioswales** 



#### **Bio-infiltration Systems**




#### **Permeable Pavements**



## **Buckingham Fountain Permeable Pavers 2009**



## Green Roof at Chicago City Hall





#### Green Alley Program

- 1,900 miles of public alleyways in Chicago, the largest of any city in the world.
- Total of 3,500 acres of impermeable surface, the equivalent area of over 5 Midway Airports.

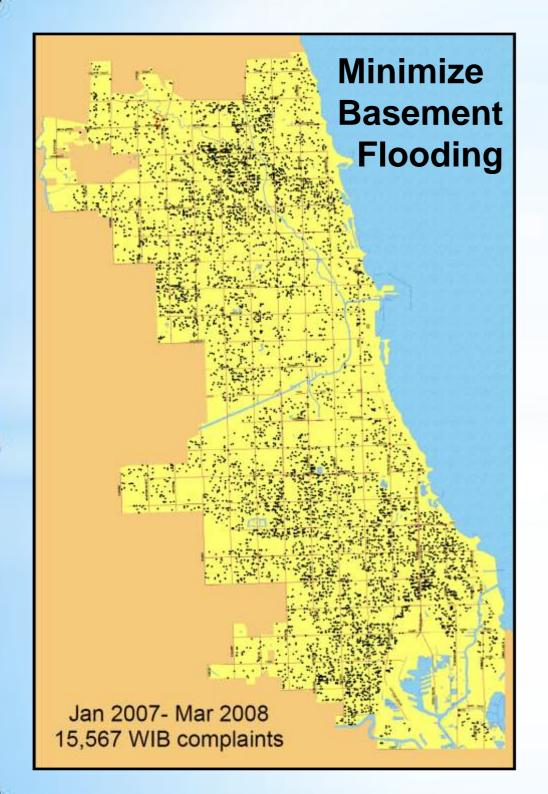
#### Alley Summary

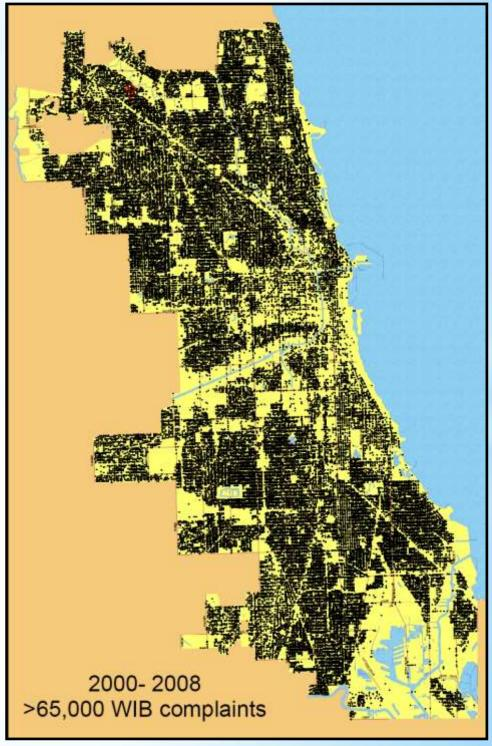
Total: 13,000 Alleys

- 20% Currently Unimproved
- 20% in Need of Repairs

#### **Urban Flooding**

- Illinois General Assembly pass the 'Urban Flooding Awareness Act' (Public Act 98 0858) in 2014.
- Act directs a host of state agencies, regional authorities, FEMA, and other relevant parties to work together with IDNR to develop and submit a report
- Report will review and evaluate the latest research, laws, regulations, policies, procedures, and institutional knowledge regarding urban flooding
- To be delivered to the General Assembly and Govenor by June 30, 2015









## Signs of Failing Stormwater Systems


- \*Poorly draining areas
- \*Erosion and scour
- \*Deposits of sediment and silt
- \*Obstructed inlets
- \*Clogged restrictor manholes
- \*Displaced rock 'rip-rap'







### Questions???



Kurt Woolford kwoolford@lakecountyil.gov (847) 377-7700