### **Beneficial Use of Dredged Material:**

### **Can Soil Sales Save Peoria Lake?**

### Chuck Theiling PhD

• Research Ecologist, US Army Engineer Research and Development Center

### 19 March, 2018



US Army Cor



Innovative solutions for a safer, better world

US Army Corps of Engineers®

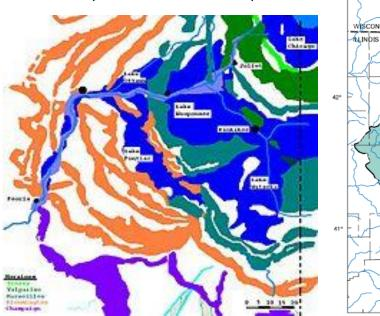
## The Root of the Problem is Glacial Outwash

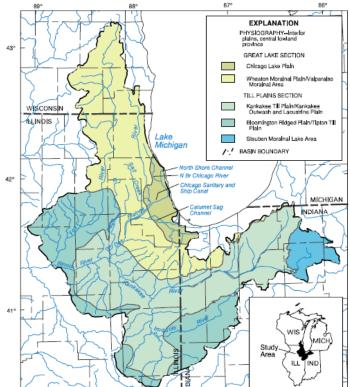
(Forever and ever....)



### **NE Illinois Glacial Sediment Kankakee Torrent**

- 14,000 18,000 ybp
- Multiple catastrophic events
- Illinois and Kankakee River channels
- Floodplain terraces & sand prairies





### = More Beachfront Property



The Daily Journal/Tiffany Blanchette

"Two chairs sit on newly deposited sandbars created after high water levels receded on the Kankakee River west of the state line"

### **=** Navigation Maintenance Costs





### = Degraded Ecosystems and Increased Flooding

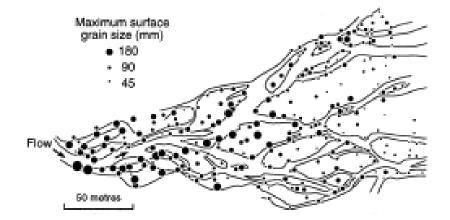


Pre-Diversion Illinois Historical Aerial Photography 1937-1947

Current Bing Maps

#### **River Sediment Sorting**

Glacial outwash will be a chronic navigation and ecosystem maintenance issue for as long as we manipulate rivers so we must develop sustainable management systems.



#### **Human Mediated Blending**

US Army Corps of Engineers • Engineer Research and Development Center

(d)

# **Motivation for Discussion**

- Chronic channel maintenance needs
- Focus on Adaptive Management including river process and function
- HQ funded Research and Development Opportunities to solve District needs
  - R&D programs (RSM, EWN, EMRRP)
  - HQ initiatives (Sustainability, EGS, Non-Structural FRM)
  - Private sector partnerships
- Demonstrated success in alternative dredged material management

#### Need for Change:

- Current plans appear to be site-specific
- More frequent groundings and emergency dredging operations
- Funding scarcity limits innovation
- Federal Standard limits opportunity
- Mission stovepipes

#### **Opportunity for Change:**

- Regional Sediment Management Program (RSM)
- Engineering With Nature (EWN)
- Dredging Operations Environmental Research (DOER)

#### Potential focus on:

- Mission Integration
- Conceptual modeling
- Model-informed strategies
- Structured Decision Making
- Co-Benefits; Ecosystem Goods and Services (Beneficial Use)

#### Reach Based Approach for Dredged Material Planning

# **Examples from Illinois River**

#### **Beardstown (Sangamon River)**

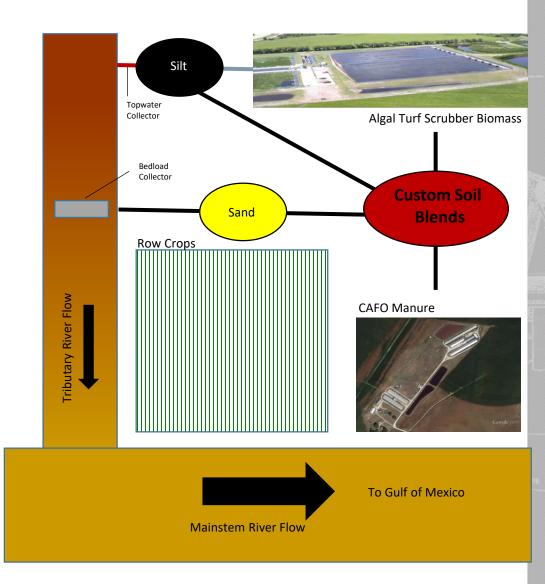
- Multiple mission issues since <1950
  - Degraded channelized floodway
  - Failing levees
  - Navigation channel dredging/stockpiles
  - Public boat harbor
  - Ecosystem restoration
- Initial RSM 2012-2014
  - Watershed scale
  - Floodplain focus
  - Geomorphic monitoring
  - Operational history

- Stage II RSM 2015
  - Conceptual modeling
  - Public meeting
  - Hydrologic model
- Stage III RSM 2016
  - Summary Report
  - Hydrologic model
  - Beneficial Use Soil making
  - ILL Hazardous Waste Research Center

### RSM 2016: Sangamon Mackinaw River Stockpile Beneficial Use Plan

- Describe techniques that could be paired with channel maintenance activities
- ID most successful techniques for Sangamon pilot
- Describe pilot and list all needed actions (permits, NEPA, plans & specs, etc.)
- Develop schedule and budget for pilot
- Describe how cost:benefit could be evaluated for full scale pilot

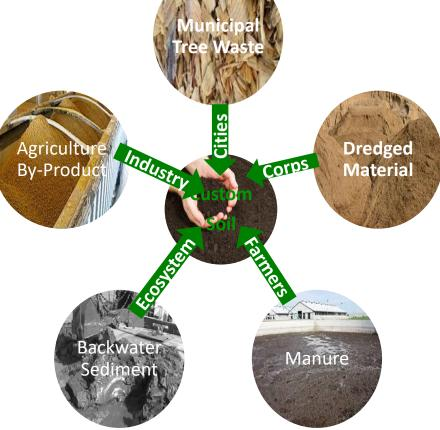
Chuck Theiling – "Unconventional Ideas" presented Aug 2015 to Breadstown, Illinois stakeholders



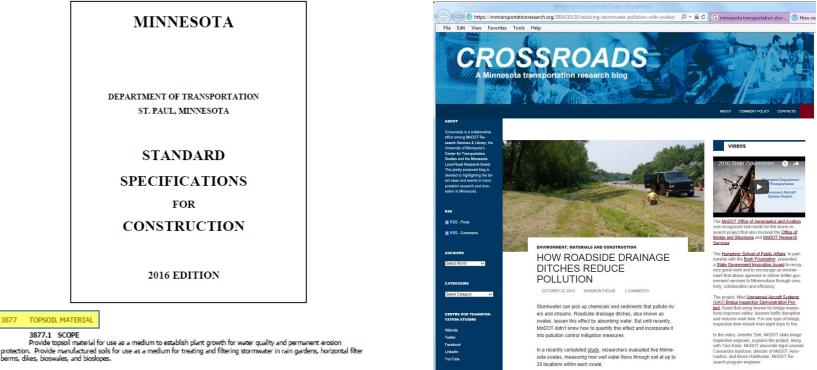
### **Manufactured Soil**



# Beneficial Use Model



### **Minnesota Dept. of Transportation**



MNDOT RESEARCH SER VICES & LIBRARY

n.org/

3877.2 REOUIREMENTS

3877

Provide loam to sandy loam topsoil from Type A and/or Type B horizon sols defined in the soil profile section of the Grading and Base Manual, from alluvial deposits, or blended from defined sand, compost, and loam to sandy loam topsoil sources. Manufactured topsoil's in section E, F, G, and H are blended on a volume basis of materials. When the individual components have been verified to meet the appropriate specification, the blended material in the ratio indicated shall meet this specification. In addition to the requirements, any of the topsoil types may require soil conditioners, plant hormones, or root stimulators in accordance with 3896, "Soil and Root Additives."

Aggregate material from sources other than gravel pits and quarries must also meet the minimum contaminants requirements in US EPA 503 or Minnesota Rule 7035.2846 Subp. 6, Sec. A.

The initial drone project drew significant media coverage and a lot of attention from other state departments of transportation from all over the

A second phase of the project was app



"There's a big push in Minnesota, and probably everywhere, to do

some of that, but we wanted to look at how much infiltration these

more infiltration," Barbara Loida, MS4 Coordinator Engineer, MnDOT Metro District, said. "We know that our ditches are doing

# **Site Operations**

#### **Mulch Compost**



Move the lightest or most valuable material the farthest. **Sand Stockpile and Blending** 



# **Site Operations**



Drying fine material



#### Input stockpiles



Custom soil inventory





2004



Sept 2009



May 2010



US Army Corps of Engineers • Engineer Research and Development Center

2015

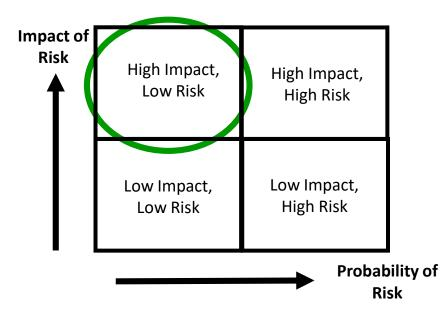
#### **Beneficial Use**

- Highway shoulder and ditch construction (DOT): "Provide manufactured soils for use as a medium for treating and filtering stormwater in rain gardens, horizontal filter berms, dikes, bioswales, and bioslopes." Mn DOT Standard Specifications for Construction 2016
- Construction
- Stormwater Management
- Rain gardens
- Ecosystem restoration
  - Backwater sediment utilization
  - Site preparation for revegetation
  - Disposal for Timber Stand Improvement (TSI) slash
- Brownfield remediation
- Contaminants remediation
- Waste recycling (as input material)
  - Municipal mulch
  - Municipal biosolids
  - Agricultural by-products
  - Livestock manure
  - Navigation dredged material

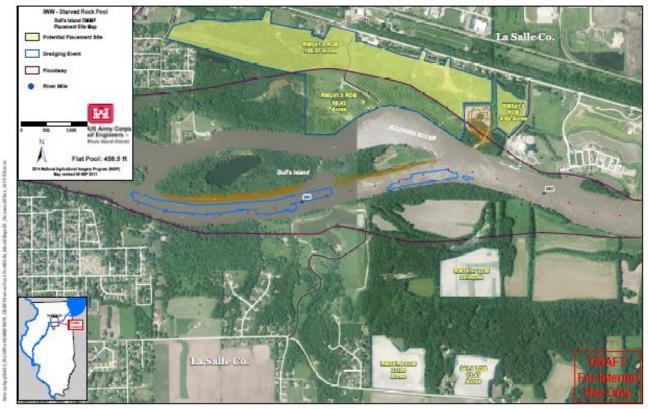
#### Matching Sources, Markets, and Missions for Increased Efficiency

### **Risk Assessment**

#### I know that Sand to Soil lands here:



# **Bulls Island**

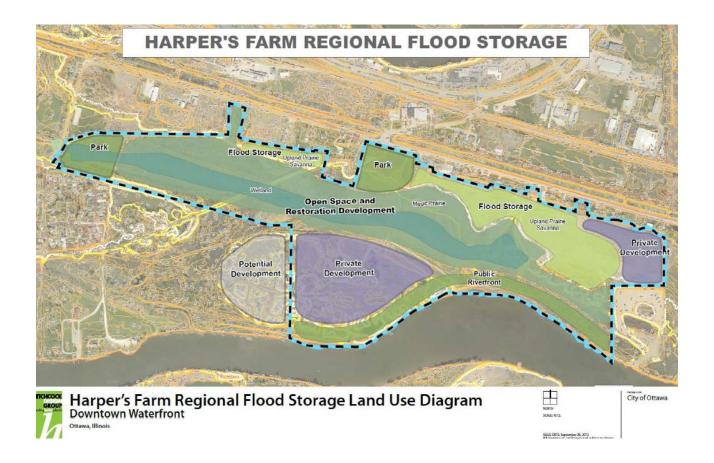


570,000 CY of dredged material (40 year plan), or ~25 acres, 285,000 (20 years); both at a depth of 15 feet. 20,000 CY/Yr for foreseeable future; overdredging potential


# **A slightly Wider View**



# A Little Downstream...




# A Little Farther Downstream...



### Not too far Upstream!





### Marketing to Construction and Stormwater Management



# **Urban Stormwater Management**

Making the rain go away "Severe downpours have become more common in recent years. All that extra rainfall is leading to more flooded basements and forcing sewage into the Chicago River and Lake Michigan. Here's what Loyola is doing to address the issue."



# **Brownfield Remediation**



Illinois DNR & Conservation & Mud to Parks

#### Mud to Parks (M2P)

The **Mud to Parks Program** is a unique, one-of-a-kind program taking river mud and returning the soil to the land. It was envisioned by Illinois' natural resource scientists in the late 1990's to address the sedimentation that is choking Illinois' rivers. Removing the sediment that was once Central Illinois topsoil, and reusing it for parks and wildlife, is a win-win solution for our environments.



Sedimentation is the biggest problem facing Illinois' river systems. In the Illinois River alone, more than 6.6 million tons of sediment go into the river basin annually. Soil eroded from rural and urban areas settles out in rivers, wetlands, detention basins, and water supply lakes. This decreases water storage capacity, reduces navigability, destroys habitat for fish and waterfowl, and impacts other recreational resources. Most river backwaters have lost over 70 percent of their capacity and are now less than two feet deep.

Mud to Parks attempts to find beneficial uses for the sediment that is clogging Illinois' rivers and lakes. The program views sediment as a resource out of place and it seeks to find innovative projects that reuse the sediment as topsoil.

The Mud to Parks Program is not limited to parks. The hundreds of thousands of tons of sediment that are dredged annually in Illinois are an under utilized resource that can provide economic benefits through innovative reuse. To date, sediment has been reused as final cover for a landfill, reclaimed a strip mine, and covered an old industrial site.



#### M2P Home

Mud to Parks Grants Contacts

Mud to Parks Past Projects

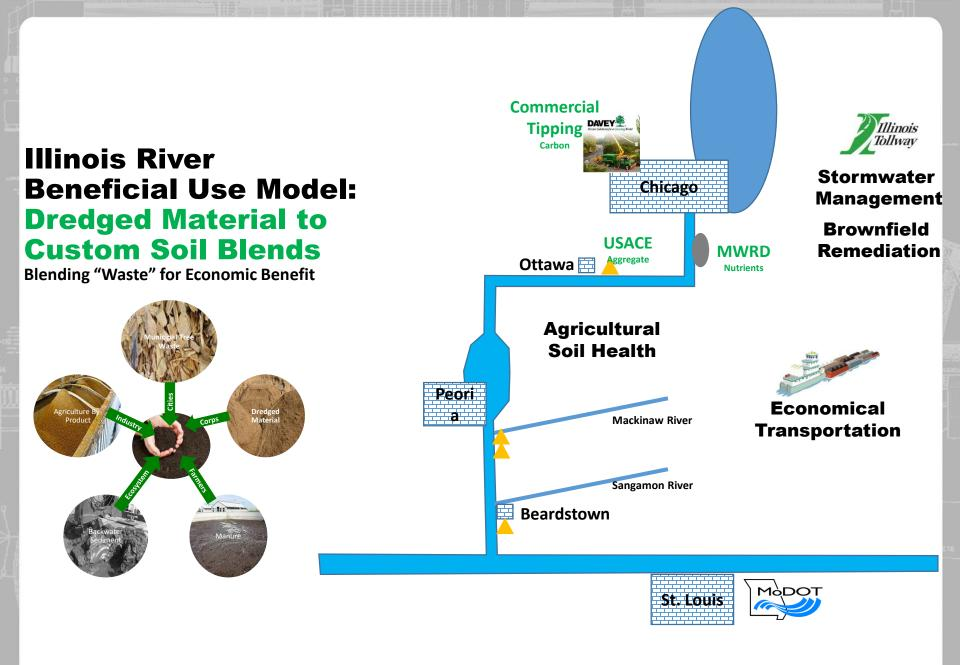




An initiative of the National Corn Growers Association, the goal of the <u>Soil Health Partnership</u> is to quantify the benefits of sustainable ag practices, including cover crops, from an economic standpoint.

"Through our long-term data collection on real working farms, we hope to demonstrate to farmers that healthy soil is also more productive soil, and can do things like improve yields over time," McFarland says.

Elyssa McFarland, Eastern Iowa SHP field manager



# Can Soil Sales Save Peoria Lake?

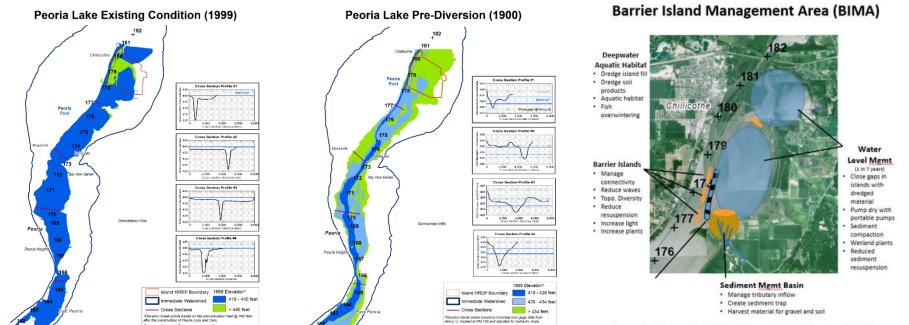


Figure 2. Conceptual Model for Multi-Objective BIMAs

# **Keys to Success**

- Develop Conceptual and Economic Models
- Share ideas broadly and build partnerships
- Sell to General Toy and MVD (friendly competition)
- Cuyahoga is the best model in the news
- Identify variations on the theme nationwide
- Capture all the Ecosystem Benefits

### **Streamside** Technologies, LLC Bedload Sediment Collector













### USACE Mackinaw River Pilot Study -2013

3- 4-										And Personnelling	The second s		
				and the second									224
													200
	**	Section 1	Measured 4 Ft Collector Production							Calculated 3			
		Time	Volume	Volume	roductio	Volume	Production	Production	Daily	Production	Production	Production	No. of Street
	Trial	Minutes	Gallons	ft <sup>3</sup>	ft3/min	yd <sup>3</sup>	yd <sup>3</sup> /min	yd <sup>3</sup> /hr	Production	30 footer	30 footer	30 footer	and the second second
	Carlos and		-					-	yd <sup>3</sup> /24hr	yd³/hr	yd <sup>3</sup> per 24hr	yd <sup>3</sup> per year	
24.2.4	1	15	6.0	0.80	0.05	0.030	0.002	0.12	2.85	0.89	21	7,807	
	2	30	20.0	2.67	0.09	0.099	0.003	0.20	4.75	1.49	36	13,012	
Set sent	3	30	13.0	1.74	0.06	0.064	0.002	0.13	3.09	0.97	23	8,457	100
a starting	4	24.5	19.0	2.54	0.10	0.094	0.004	0.23	5.53	1.73	41	15,136	tend.
	5	30	10.0	1.34	0.04	0.050	0.002	0.10	2.38	0.74	18	6,506	
	6 grate off	4.5	2.0	0.27	0.06	0.010	0.002	0.13	3.17	0.99	24	8,674	and the second s
5.5	7 grate off	8.93	6.0	0.80	0.09	0.030	0.003	0.20	4.79	1.50	36	13,114	
CO.C.	8 grate off	14.16	10.0	1.34	0.09	0.050	0.003	0.21	5.04	1.57	38	13,783	2.4.4
10.6 10 10 10	o grate Un	14.10	10.0	1.34			0.005	0.21	5.04	1.57	50	13,705	1 1



"If four 30 ft collectors were installed to span the breath of the Mackinaw River (i.e., a total collector length of 120 ft), their collective production rate would be approximately 43,240 yd<sup>3</sup>/year. "